

ISIAH LEGGETT
Montgomery County Executive

Montgomery County
Department of Transportation
(MCDOT)

DIVISION OF TRANSPORTATION ENGINEERING

100 Edison Park Drive, 4th Floor Gaithersburg, Maryland 20878 Phone: 240. 777. 7220 Fax: 240. 777. 7277

Bruce Johnston, P.E.

Division Chief

Sogand Seirafi, P.E.Engineering Services Specialist

Dan Sheridan, P.E.
Planning and Design Chief

Girum Awoke, Ph.D., P.E.
Construction Chief

Tim Cupples, P.E. Design-Build Chief

Tom M. Reise
Property Acquisition Chief

For alternative formats of this newsletter, please contact the Division of Transportation
Engineering at 240. 777. 7220 (voice).
TTY users call MD relay.

The Plan Ahead

is a project newsletter published by the Montgomery County Department of Transportation (MCDOT).

THE PLAN AHEAD

August 2014

Arthur Holmes, Jr., Director, Department of Transportation

Goldsboro Road Pedestrian & Bicycle Improvements Preferred Alternative

n December 4, 2013, the Montgomery County Department of Transportation (MCDOT) held a public meeting at Walt Whitman High School to present and share information on the planning study to evaluate master planned bicycle lanes and sidewalk along the onemile stretch of Goldsboro Road from MacArthur Boulevard to River Road. 43 people attended the meeting. MCDOT presented three alternatives and solicited comments.

To date, 61 out of 65 comments that the Department received expressed support for the project and/or one of the alternatives.

GOLDSBORO ROAD

Goldsboro Road is an undivided two-lane roadway with a posted speed limit of 35 mph and fronted predominately by residential communities. At the western limit of the project is Glen Echo Park, small commercial center, and the MacArthur Boulevard Trail which parallels the C&O Canal. Despite having major pedestrian attractions, access to Ride-On Route 29, there is limited pedestrian connectivity and no marked bike lanes along Goldsboro Road.

The 2005 Countywide Bikeway Functional Master Plan proposes on-street bike lanes BL-1 along Goldsboro Road.

PREFERRED ALTERNATIVE

Based on the public comments we received and input from agency stakeholders, the Preferred Alternative is a refinement of the December 2013 Alternate 2. Due to the limited space in the newsletter, the typical section is provided below. However, you may view detailed plans of the Preferred Alternative online at the project website:

http://www.montgomerycountymd.gov/dot -dte/projects/goldsboro/index.html


The Preferred Alternative provides safe, direct pedestrian and bicycle access along the Goldsboro Road, provides connections to existing and proposed bicycle and pedestrian facilities, improves access to transit facilities, complies with the master-plans, and includes crosswalks and refuge islands to allow pedestrians to safely cross Goldsboro Road, River Road and MacArthur Boulevard.

The proposed typical section for Goldsboro Road meets the Montgomery County Design Standards and will include the following features:

- Two 11-foot travel lanes
- 5 to 5.5-foot bike lane in each direction
- 5-foot wide sidewalk along the north side, with green buffer
- 5- foot wide sidewalk along the south side at select locations, with green buffer
- Street lighting

Proposed Goldsboro Road Typical Section 107' +/ EXISTING, ROW VARIES POLE 5' 6.5' 5.5' 11' 11' 5' ISIDE-WALK BUFFER BIKE WESTBOUND EASTBOUND BIKE WALK LANE TRAVEL LANE TRAVEL LANE LANE 35' +/ EXISTING ROADWAY

To view Preferred Alternative detailed plans, please link to: http://www.montgomerycountymd.gov/dot-dte/projects/goldsboro/index.html.



Isiah Leggett

Montgomery County Executive

Your input is important!
Please provide us with your comments and return by:

FRIDAY AUGUST 29, 2014

Montgomery County
Department of Transportation

DIVISION OF TRANSPORTATION ENGINEERING

100 Edison Park Drive, 4th Floor Gaithersburg, Maryland 20878

Project Manager: GREG HWANG

P: 240. 777. 7279 F: 240. 777. 7277

For alternative formats of this
Comments Form, please
contact
the Division of
Transportation Engineering
at:
240. 777. 7220 (voice).
TTY users call MD Relay.

GOLDSOBORO ROAD PEDESTRIAN & BICYCLE IMPROVEMENTS

Project Website: http://www.montgomerycountymd.gov/dot-dte/projects/goldsboro/index.html

PUBLIC COMMENTS FORM

August 2014

Arthur Holmes, Jr., Director, Department of Transportation

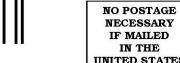
PUBLIC COMMENTS FORM – MCDOT Welcomes your Feedback!


Public input is the key to an effective planning process, as it allows MCDOT to understand the concerns of the community. We encourage you to complete the form below. Your comments will become a part of the public files and may be included and/or summarized in the Project Prospectus and other public documents. Due to the high volume of comments we receive, MCDOT regrets that responses will not be provided to all comments, but we assure you that all comments will be read and evaluated.

PLEASE PRINT

lame:	Date:		
Address:			*\
City/Town:	State:	Zip:	
Phone:			
E-mail:			G
Comments:			
The Boundary of the State of th			2 2
			EU4
AND DESCRIPTION OF THE PERSON			
			1
	All Marine		









POSTAGE WILL BE PAID BY ADDRESSEE

MONTGOMERY COUNTY MARYLAND **101 MONROE ST** ROCKVILLE, MD 20897-5044

-դովիկնվիվըվինինդ Միջելիկով ՈիիեդիվեդիրՄիսկուդ

DO NOT STAPLE

FOLD AND TAPE

DO NOT STAPLE

FOLD AND TAPE

Montgomery County Department of Transportation (MCDOT) Welcomes Your Feedback! Please use this postage paid form to submit your written comments.



GOLDSBORO ROAD PEDESTRIAN AND BICYCLE IMPROVEMENTS

> **POSTAGE PAID BY THE** MONTGOMERY COUNTY DEPARTMENT OF TRANSPORTATION

Project Manager: GREG HWANG Greg.Hwang@montgomerycountymd.gov



PROJECT PROSPECTUS

The Project Prospectus is the culmination of the Phase I Planning Study, documenting the evaluation of concepts, analysis of impacts, and participation and comments from the public and other stakeholders. The Project Prospectus is anticipated to be completed and made available online at the project website in August 2014.

FACILITY PLANNING PHASE II

Once the Project Prospectus is approved, the Goldsboro Road Pedestrian and Bicycle Improvements project will advance to Facility Planning, Phase II.

A new MDCOT Project Manager will be assigned, and he/she will continue open

dialogue with the public and all stakeholders. During the Phase II process, 35% design plans will be developed, as well as a detailed schedule and cost estimate. Phase II for



Montgomery County Department of Transportation (MCDOT)

Division of Transportation Engineering

Phone: 240-777-7220 Fax: 240-777-7277

100 Edison Park Drive, 4th Floor

Gaithersburg, Maryland 20878

WE WANT YOUR FEEDBACK!

Please submit any comments or feedback you want to share with our office by August 29, 2014. We encourage you to use the postage-paid Public Comments Form included with this newsletter. You may also e-mail your Planning comments directly to the project manager at: Greg.Hwang@montgomerycountymd.gov



Improvements is estimated to be completed in Summer 2016.

Goldsboro Road Pedestrian and Bicycle

At the end of 35% design, there is enough information to allow elected officials and the public to determine whether or not to fund 100% design and construction of the project as it competes for funding with all the other transportation projects in the County. The County Executive and the County Council will make the final funding decisions.

During the life of the Goldsboro Road Pedestrian and Bicycle Improvements project, your feedback and input is vital. MCDOT encourages you to stay involved!

For more information, please contact Greg Hwang - Project Manager Phone: 240.777.7279 Email: Greg.Hwang@montgomerycountymd.gov Project Website: http://www.montgomerycountymd.gov/dot-dte/projects/goldsboro/index.html