



<><< PURPOSE OF PUBLIC MEETING >>>>

- Introduce project team
- Outline project purpose and need
- Share background data
- Present alternatives and draft concepts
- Explain project procedure and schedule
- Listen to community's concerns and gather feedback

Planning

Feasibility Study FOREST GLEN PASSAGEWAY

<<< PURPOSE OF PROJECT >>>>

- To provide a grade separated pedestrian passageway across Georgia Avenue at Forest Glen Road for improved safety
- To provide direct access to Forest Glen Metro Station and improved ADA accessibility to the mezzanine of the Metro Station





3

April 10, 2012



FOREST GLEN PASSAGEWAY

<>< NEED FOR PROJECT >>>>

- There is a <u>need</u> for improved pedestrian safety at the intersection and improved access to the Metro Station
 - Highly congested intersection
 - Frequent conflicts between pedestrians and vehicles
 - 90% of pedestrians crossing Georgia Ave are to/from the Metro Station
 - No existing direct ADA access to the mezzanine of the Metro Station



<<< existing site conditions >>>>



5



Feasibility Study April 10, 2012 FOREST GLEN PASSAGEWAY

<><< EXISTING VEHICULAR TRAFFIC CONDITION >>>>

- Highly congested intersection 80,000 vehicles/day
- Long signal cycle – 150 seconds
- Potential pedestrian delay ≈ 140 seconds
- Long delay encourages jaywalking

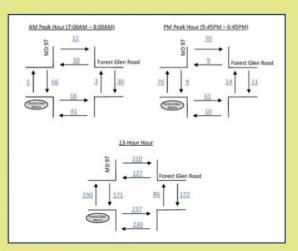




April 10, 2012

(SINGHEISTRANOFRATIONS)

- Counts performed Tuesday, April 26, 39 hificant crossings of all 4 legs of the intersection
- > 800 crossings of Georgia Avenue
 - 90% of pedestrian activity is to/from Metro



7



Feasibility Study April 10, 2012 FOREST GLEN PASSAGEWAY

 $\langle\langle\langle\langle$ ALIGNMENT OPTIONS $\rangle\rangle\rangle$















Feasibility Study April 10, 2012 FOREST GLEN PASSAGEWAY

<<<<r><<<<<p><</p>

- 90% of pedestrian traffic is related to Metro
- Preferred Alternatives should provide direct access to Metro







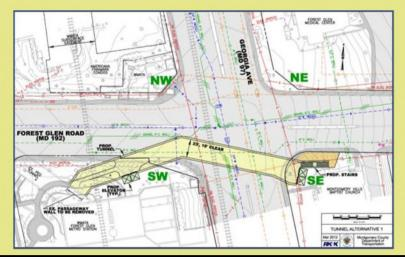
9




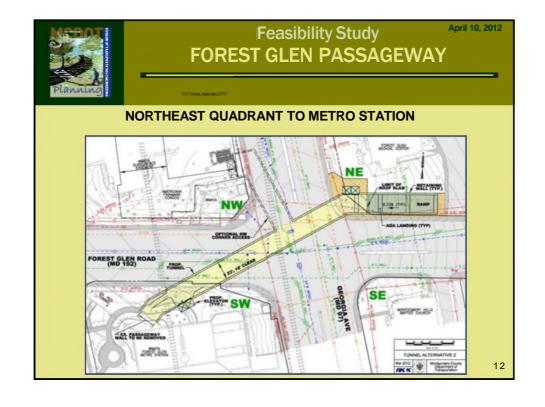
Feasibility Study April 10, 2012 FOREST GLEN PASSAGEWAY

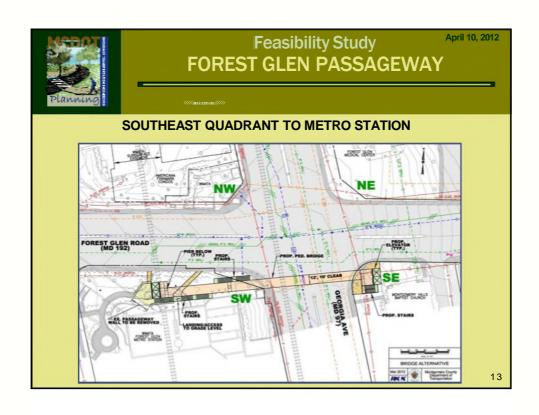
CILINNEALIBRAUMED


SOUTHEAST QUADRANT TO METRO STATION












<<< ALTERNATIVE COMPARISON >>>>

	Tunnel Alternative 1 (SE Quadrant to Metro)	Tunnel Alternative 2 (NE Quadrant to Metro)	Bridge Alternative 1 (SE Quadrant to Metro)
Length (Ft)	•303	•324	•270
Width (Ft)	•23 (18 Ft Clear)	•23 (18 Ft Clear)	●12 (10 Ft Clear)
Estimated Pedestrian Usage (Crossing MD 97/ Day)	•759	•461	•683
Average Travel Time Savings (Sec/Pedestrian)	•119	•103	•57
Construction Duration	•39 months	•39 months	•15 months
Maintenance of Traffic	Partial Night Time Work (18 months) Overnight Lane Closures to 2-3 Lanes on Georgia Ave and Forest Glen Rd	Partial Night Time Work (18 months) Overnight Lane Closures to 2-3 Lanes on Georgia Ave and Forest Glen Rd	Partial Night Time Work (3 months) Overnight Lane Closures to 2- 3 Lanes on Georgia Ave. Single overnight complete closure of Georgia Ave
Properties Impacted	•1 Property, 2200 Square Feet	•1 Property, 4100 Square Feet	•1 Property, 1500 Square Feet
Utility Impacts	High - Underground, overhead, and traffic signal	High - Underground, overhead, and traffic signal	Moderate - Overhead and traffic signal
Construction Cost	•\$11.5M	•\$12.1M	•\$5.8M

Recommendation:
(Note: A recommendation for a preferred alternative will be made after consultation with the project team, solicitation of public comment, and review by county officials.)





Feasibility Study

April 10, 2012

FOREST GLEN PASSAGEWAY

««ceuvaribeavai»»

- Public Meeting on April 10, 2012
- Comment Period thru April 24, 2012
 - By postage paid comment card
 - By mail or e-mail to Project Manager

Project Manager: Greg Hwang

Mailing Address: Department of Transportation Division of

Transportation Engineering 100
Edison Park Drive, 4th Floor
Gaithersburg, Maryland 20878

E-mail: Greg.Hwang@montgomerycountymd.gov

Phone: 240-777-7279 Fax: 240-777-7277

Division of Transportation Engineering Home Page: http://www.montgomerycountymd.gov/dot-dte/index.html