
WELCOME

Norfolk Avenue Shared Street Feasibility Study

Public Meeting

September 20, 2023







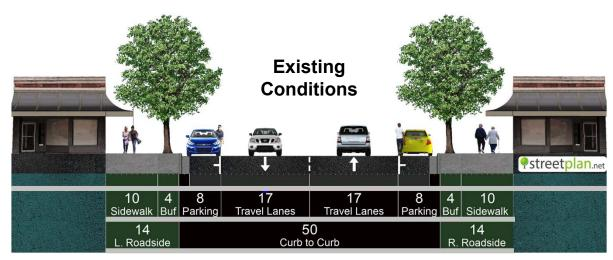


Public Meeting
September 20, 2023

Existing Condition

Norfolk Avenue existing street

- No changes proposed for the roadway
 - Two 17' travel lanes
 - Two 8' parking lanes
 - Four-foot buffers
 - Ten-foot sidewalks

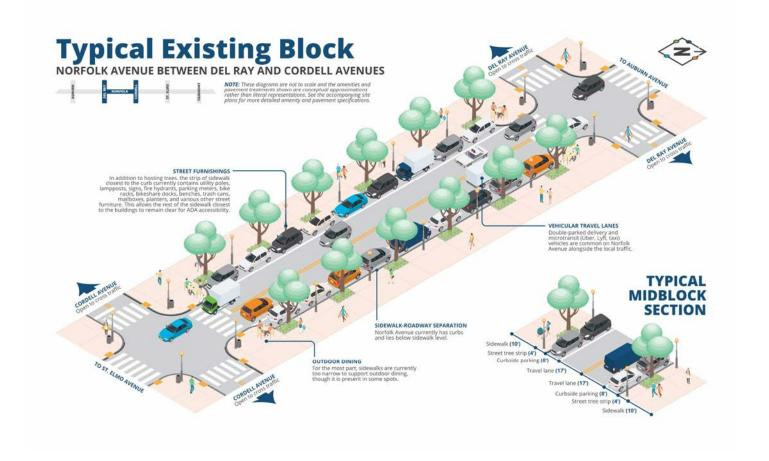


Illustrations represent a typical section facing west along Norfolk Avenue. Specific areas may vary. All dimensions are shown in feet.



Existing Condition

Norfolk Avenue, Existing Street







Summary

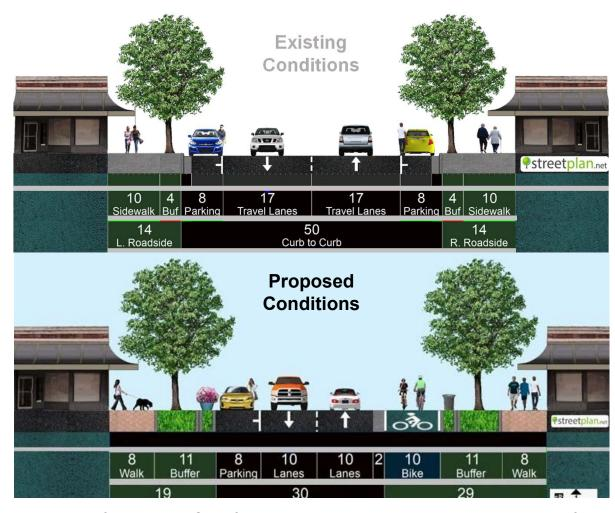
- Green Corridor Section
 - Rugby Avenue to Del Ray Avenue and Fairmont Avenue to Woodmont Avenue
 - 2-way cycle track
 - On-street parking southside of Norfolk Avenue
 - Reconfigured Rugby Avenue intersection
 - Raised crosswalk across Rugby Avenue
- Streetery, Curbless Section
 - Del Ray Avenue to Fairmont Avenue
 - Incorporated BUP streetery concept
 - Raised roadway provides consistent slope building face to building face
 - Enhanced pavement types, patterns, and colors
 - Raised intersections
 - Delivery areas at intersecting streets





Green Corridor

- Narrow lanes from Del Ray Avenue to Rugby Avenue to maximize pedestrian / green space and a separated cycle track.
 - Ten-foot travel lanes
 - Ten-foot separated cycle track
 - 11' buffer space to allow for street trees and green infrastructure, as practicable
 - · 8' sidewalks
 - Parking provided on southside of Norfolk **Avenue**

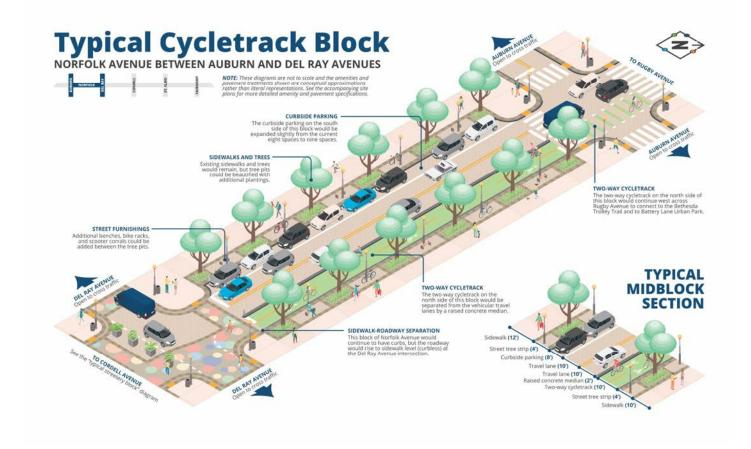


Illustrations represent a typical section facing west along Norfolk Avenue. Specific areas may vary. All dimensions are shown in feet.





Green Corridor / Cycletrack

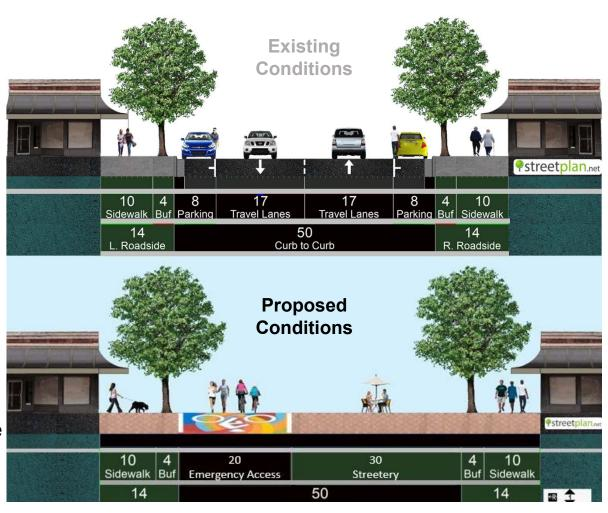






Streetery, Curbless

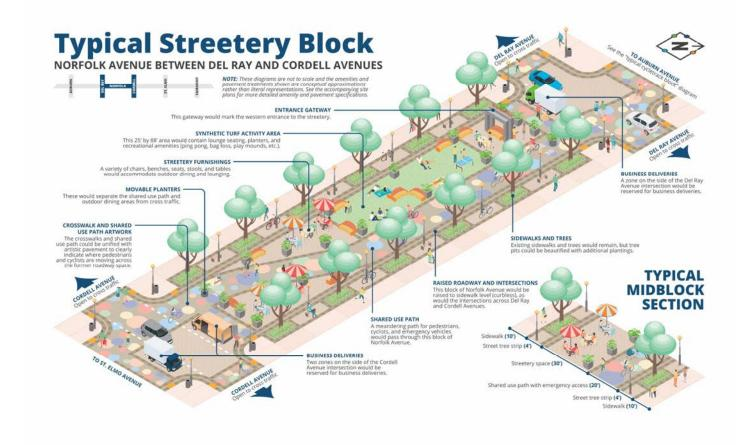
- Roadway closure from Fairmount Avenue to Del Ray Avenue to allow maximum space for nonvehicular use.
 - 20' wide emergency access / shared-use path (location varies)
 - 30' streetery areas on either side of roadway (location varies)
 - 14' area for trees, sidewalk, etc.
 - Parking removed this section of Norfolk Avenue
 - Raised intersections at cross streets



Illustrations represent a typical section facing west along Norfolk Avenue. Specific areas may vary. All dimensions are shown in feet.



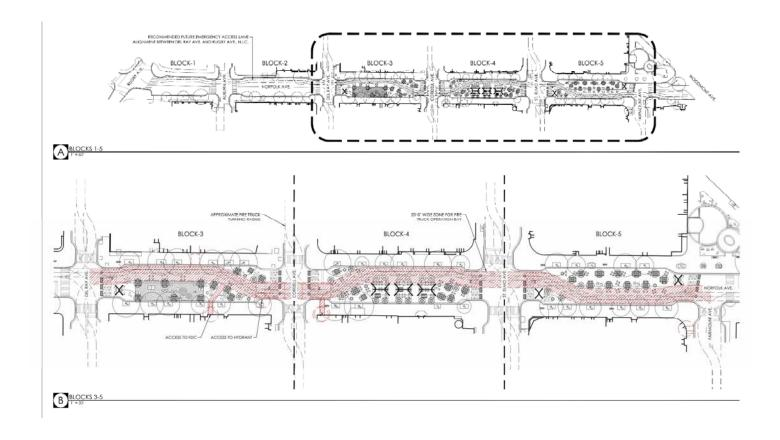
Streetery, Curbless





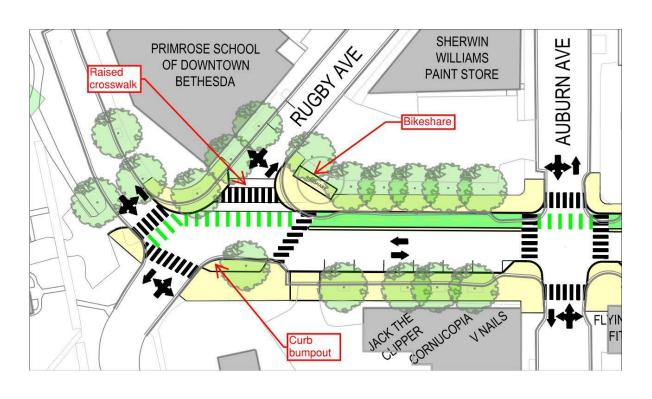


Bethesda Urban Partnership (BUP) Streetery Concept





Detailed View of Cycle Track



- 10' wide 2-way cycle track
- Relocated bikeshare
- Raised crosswalk
- Added curb bumpouts



Detailed View of Intersection

- Enhanced materials for crosswalks
- Incorporated delivery truck parking
- Included raised intersections
 - Provide consistent walking surface
 - Provide traffic calming for cross streets

