ASPEN HILL NEIGHBORHOOD GREENWAY PILOT PROJECT

PUBLIC MEETING

JUNE 6, 2019









Outline

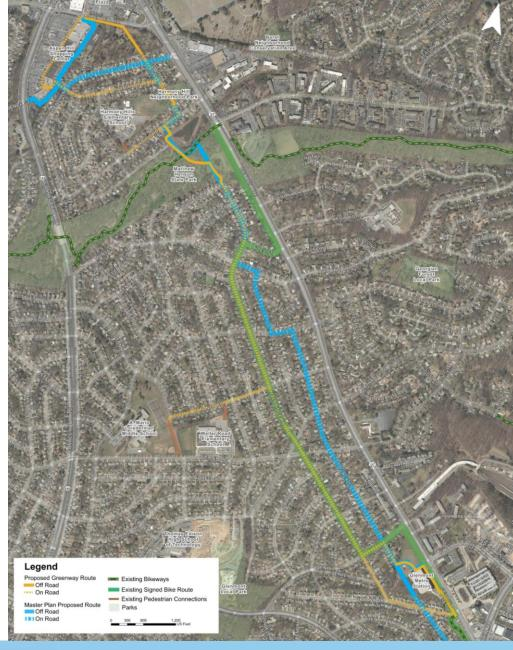
- Project Overview
- Proposed Improvements
- Q&A

Project Overview

Aspen Hill Neighborhood Greenway Pilot Project

Glenmont Metro to Shopping Centers Route

- Uses low motorized traffic volumes and speeds
- Parallel to Georgia Avenue
- Connectivity between:
 - County-Wide Trail Network
 - Glenmont Metro
 - Shopping Centers
 - Neighborhood Schools








Neighborhood Greenway

Guidance:

BICYCLE FACILITY DESIGN TOOLKIT

Montgomery County Planning Department (July 2017)

- Prioritize Walking and Bicycling
- Low Traffic Volumes and Speeds
- Residential Streets
- Traffic Calming Devices
- Crossing Improvements
- Signed Route







IPBI, Alta Planning + Design, Portland State University. Bicycle Boulevard Planning and Design Guidebook. 2009. NACTO. Urban Bikeway Design Guide. 2nd Edition.

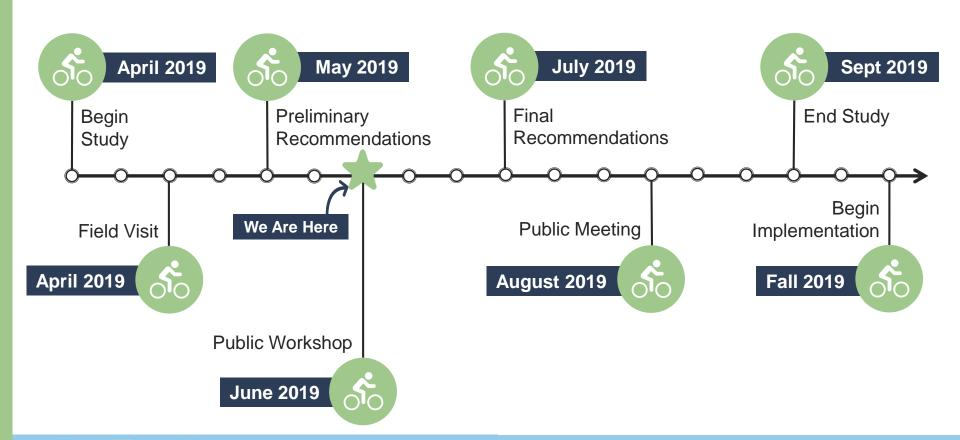
Portland Bureau of Transportation. Neighborhood Greenway Assessment Report. 2015.





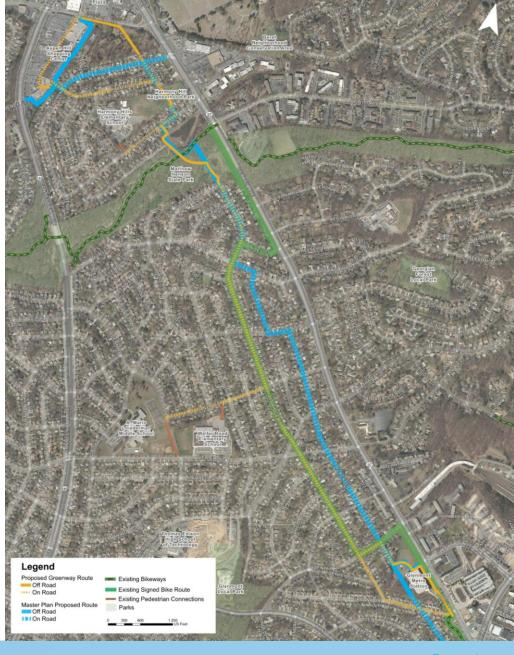
Project Overview

Pilot Project: Accelerated Schedule



Proposed Alignment

- Primary Route
 - Palmira Lane
 - Connection to Aspen Hill Shopping Center
 - Loyola Street
 - Connection to North Gate Plaza
 - Coordinate access through Montgomery County Humane Society Campus
 - Ralph Road
 - Holdridge Road
- Spur Route Connections
 - Janet Road to Schools
 - Denley Road and Flack Street to Glenmont Metro







Short-Term Recommendations

- On-Road Improvements
 - Wayfinding Signing / Branding
 - Pavement Markings



Bike Route Signing - Niles Street and Holdridge Road



Bicycle Boulevard Pavement Marking Image Source: NACTO





Short-Term Recommendations


- Intersection / Speed
 Management Improvements
 - Bicycle Forward Stop Bars
 - Curb Extensions
 - Neighborhood Traffic Circles
 - Switching stop signs to side street stop only





Short-Term Recommendations

- Aspen Hill Shopping Center & North Gate Plaza
 - Convenient Bicycle Parking
 - Improved Bicycle Access through Parking Lots
 - Bicycle cut throughs in speed humps
 - Shared Lane Markings (Sharrows)

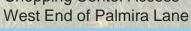


MCDOT

Longer-Term Recommendations

- Access Management
 - Remove Bollards
 - Restrict Parking
 - Evaluate Lighting
 - Pave connections between on-road and off-road segments









Longer-Term Recommendations

- Off-Road Connections
 - Harmony Hill Neighborhood Park
 - Matthew Henson Trail
 - Montgomery County Humane Society Campus






Matthew Henson State Park Access -North End of Holdridge Road







Contact



Kyle Lukacs, AICP Project Manager



240-777-7207



kyle.lukacs@ montgomerycountymd.gov



https://www.montgomerycountymd.gov/dot-dte/projects/aspenhill/index.html



